

Workshop Agenda

- » Welcome and Introductions
- » Presentation: What is Envision Contra Costa 2040?
- » Q&A
- » Small Group Conversations
- » Reports Back
- » Next Steps





Envision Contra Costa 2040



General Plan



Zoning Code




Climate Action Plan

Environmental Impact Report

What is the General Plan?

"Constitution" for development and conservation

- Establishes countywide vision and supporting goals, policies, and implementation measures
- Provides consistent direction for future development
- Balances growth, conservation, and quality of life
- Documents baseline environmental conditions



Components of the General Plan

» Required Topics

- Land Use
- Transportation
- Safety
- Noise
- Open Space
- Conservation
- Environmental Justice
- Housing (adopted 2015)

- » Optional Elements in Current General Plan
 - Growth Management
 - Public Facilities/Services



Four Themes Throughout the Plan

- » Economic development
- » Sustainability
- » Community health
- » Environmental justice



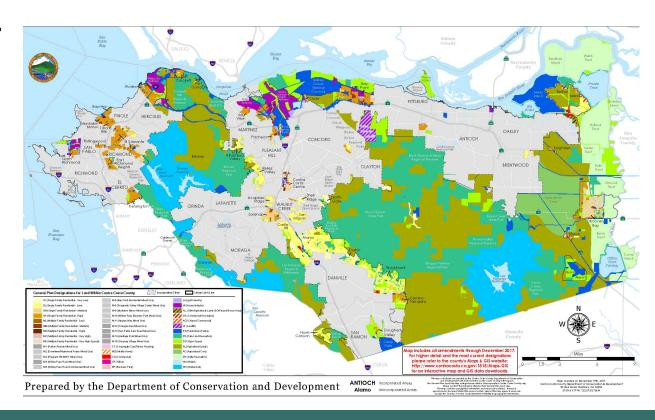
What is Environmental Justice?

The fair treatment of people of all races, cultures, and incomes with respect to the development, adoption, implementation, and enforcement of environmental laws, regulations, and policies.

CALIFORNIA GOVERNMENT CODE §65040.12(E)

Land Use Map

- » Development standards for each land use designation
 - Maximum residential density (housing units per acre)
 - Maximum nonresidential floor area ratio (FAR)
- » Framework for zoning map



How Does the General Plan Affect You?

- » How you and your neighbors can develop and use property
- » How easy it is to get to your job and services
- » The number and types of jobs available in your community
- » The look and feel of neighborhoods





How Does the General Plan Affect You?

- » How roadways are designed and improved
- » Number and quality of parks available to you
- » Risk to you and your property from hazards
- » How cultural and natural resources around you are conserved

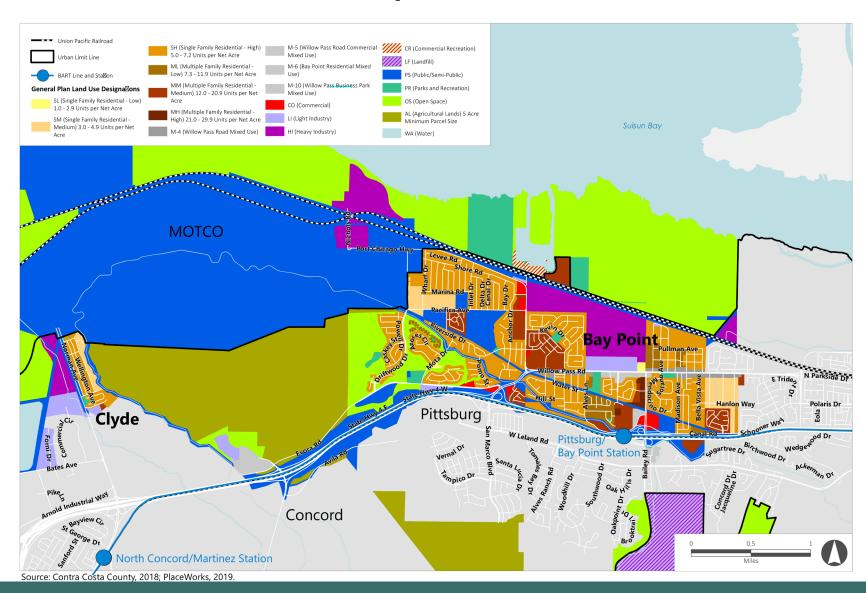




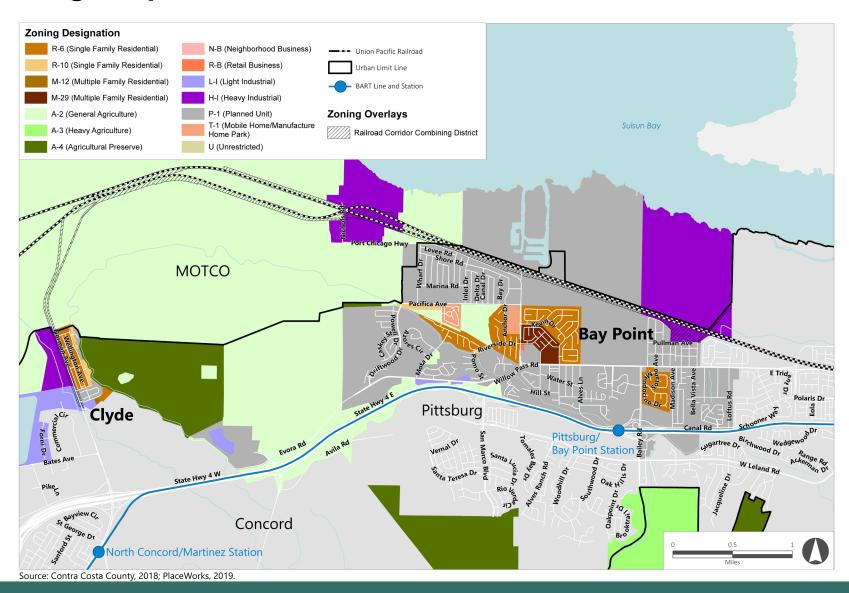
What is the Zoning Code?

- » Zoning map and districts
- » Regulations that control physical development
 - Allowed uses
 - Permitting requirements
 - Specific site development standards setbacks, parking, lighting, signage, fences, trash enclosures, etc.
- » General Plan vs. Zoning Code
 - Zoning Codes implement the General Plan with specific development regulations, e.g.:
 - General Plan = "Commercial"
 - Zoning Code = "Local Commercial"

General Plan Land Use Map



Zoning Map



Climate Action Plan (CAP) Update

» What is the CAP?

- Sets greenhouse gas (GHG) emissions reduction targets for the county
- Establishes a plan to reach those targets
- Implements the climate-related policy direction of the General Plan



» Why is the CAP being updated?

- State law has changed since the CAP was adopted (in 2015)
- New reduction strategies are available
- Evolving understanding of resilience and adaptation
- Opportunity to improve how the CAP is implemented
- More extensive support for greater equity
- CAP can better integrate with the new General Plan

Environmental Impact Report (EIR)

» California Environmental Quality Act (CEQA) requires disclosure of a project's potential impacts on the physical environment

» EIR must:

- Disclose information about the effects the project could have on the physical environment
- Identify mitigation measures, if necessary
- Describe feasible alternatives to the proposed project

» Public review

- Initial 30-day scoping period tell us what to analyze
- Minimum 45-day review of Draft EIR comment on the analysis

Envision Contra Costa 2040 Process

Phase	Schedule
Existing Conditions	Winter 2018 – Spring 2019
Countywide Updates & Community Profiles	Spring – Fall 2019
Draft General Plan and Zoning Code	Summer 2019 – Winter 2019/2020
Climate Action Plan	Summer 2019 – Winter 2019/2020
Environmental Impact Report and Fiscal Analysis	Fall 2019 – Summer 2020
Public Review and Adoption	Summer – Winter 2020

Opportunities for Public Involvement

» Community-Based Meetings

- Identify issues and vision
- Formulate community goals and objectives
- Gather feedback on community profile

» Subregional Workshops

- Present project overview and identify issues, hopes, and concerns
- Generate ideas for General Plan, Zoning Code, and Climate Action Plan
- Present Draft General Plan and Draft Climate Action Plan



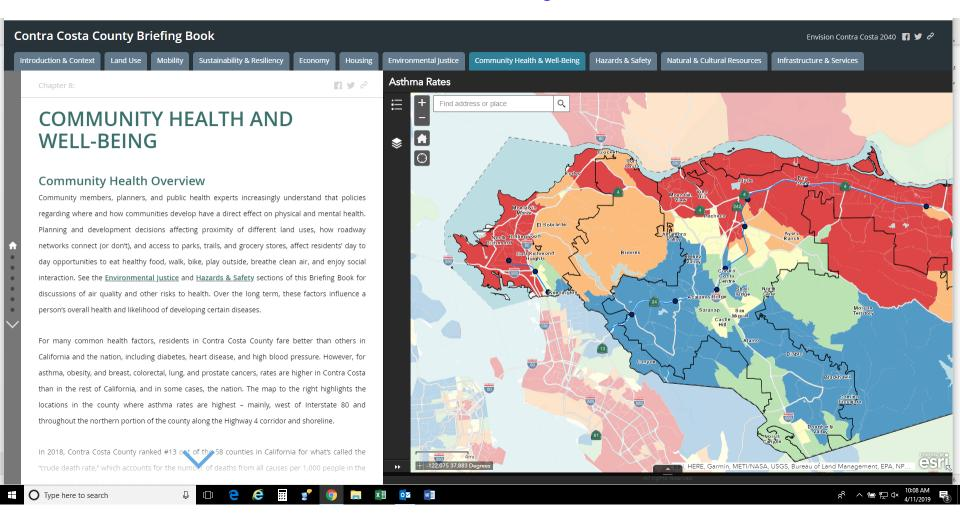
Opportunities for Public Involvement

- » Envisioncontracosta2040.org
- » Online questions
- » Focused Meetings
- » Sustainability Commission
- » Planning Commission
- » Board of Supervisors



Online Briefing Book

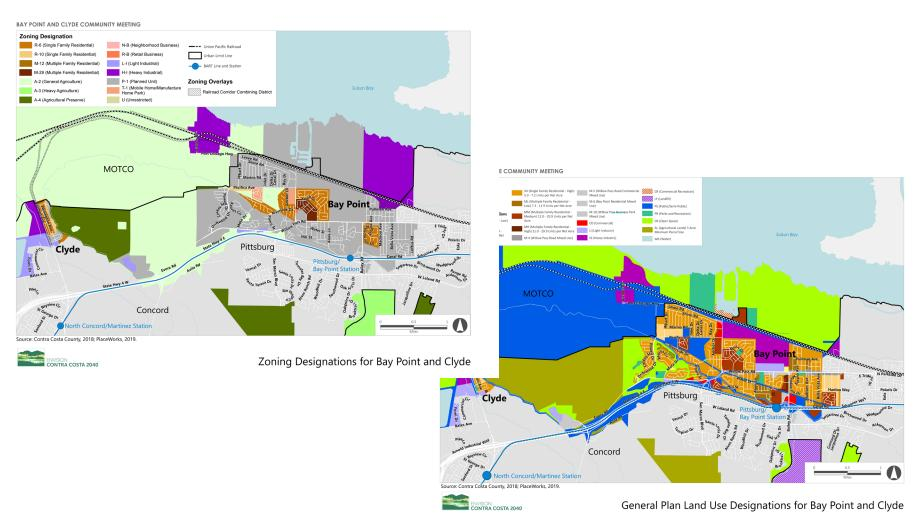
Envisioncontracosta2040.org > Documents



Workshop Exercise

- » Break into small groups and discuss:
 - What do you like most about Bay Point or Clyde? What would you like to see supported, preserved, or enhanced as part of this planning effort?
 - What are the challenges facing Bay Point or Clyde? What would you like to see changed in order to make it a better place to live and work?
 - Do you think there are changes are needed to the planned land uses shown in the General Plan land use and zoning maps? If so, what changes are needed?

Workshop Exercise



Workshop Exercise

» Reports Back

- Choose a representative from your small group
- Representative summarizes
 highlights of your small group
 discussion to the larger group
- Keep reports brief (1 to 2 minutes)





Next Steps

- » Continue first round of community meetings
- » Subregional Workshop series
 - First round: May 2019
- » Focused meetings
- » Upcoming meetings
 - April 22, 2019: Sustainability Commission
 - April 23, 2019: Contra Costa Centre
 - April 24, 2019: Discovery Bay
- » Monitor website for updates:





